# Boiler Beach Road Traffic Study

COMMUNITY CAFÉ EVENT

AUGUST 24, 2022





# Meeting Overview





Background Information



Identification of Constraints and Opportunities



Community Café Discussion



Next Steps

# Introduction

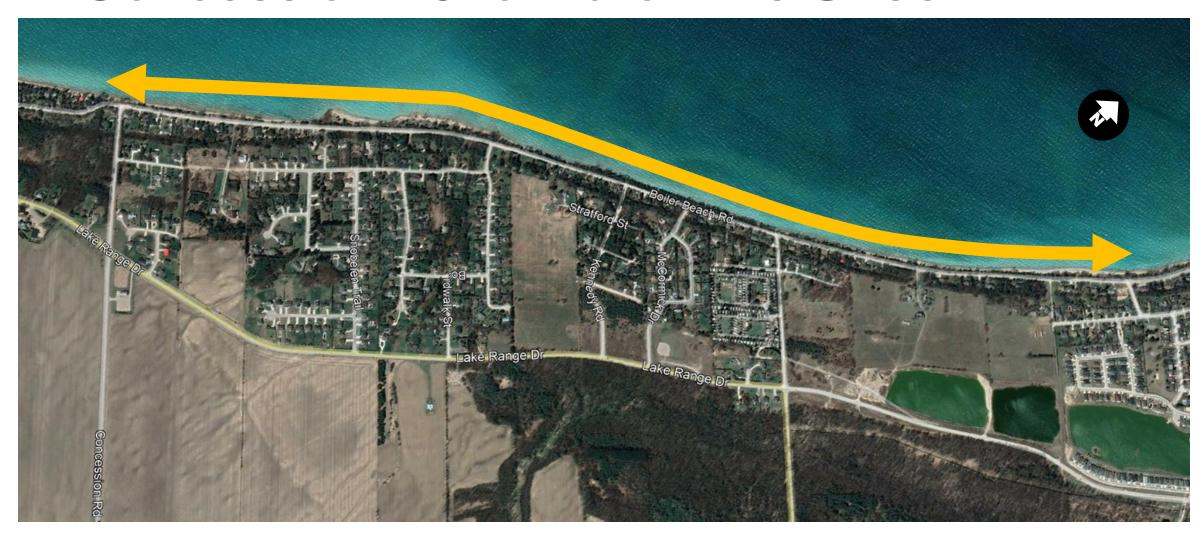
### Introduction

BTE has been retained by the Township of Huron-Kinloss to complete a traffic study on Boiler Beach Road from Concession 10 to Huronville Street.

The purpose of tonight's meeting is for us to gain a better understanding of issues and any concerns or ideas you have during this data collection phase before any decisions / recommendations are made.

Any potential major changes to the corridor will still be subject to the completion of a Class Environmental Assessment.

### Concession 10 to Huronville Street



# Background

### **PROJECT OVERVIEW**

2018 – Parking on Boiler Beach Road added to the Township Strategic Plan

Spring 2019 – Township began the design process of the reconstruction of Boiler Beach Road

July 2019 – A legal survey of Boiler Beach Road was completed to define the limits of the road allowance

July 2020 – Engineers presented design options for Boiler Beach Road which did not include all our goals

Dec. 2020 – Township decided to defer the construction project and investigate other solutions

Jan. 2021 – Township began investigating the possibility of a one-way road conversion

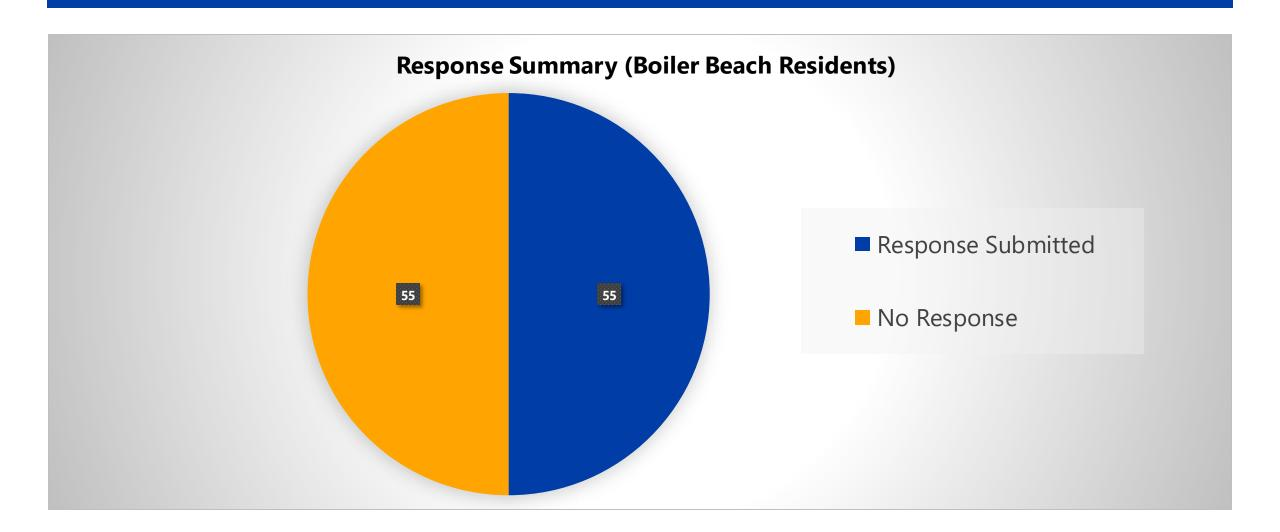
March 2022 – Township retained BT Engineering to study the impacts of a one-way road conversion

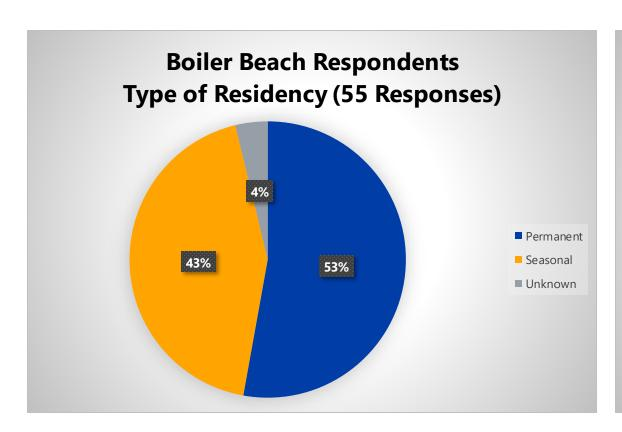
July 2022 – A survey was mailed to Boiler Beach residents and launched on HaveYourSayHK

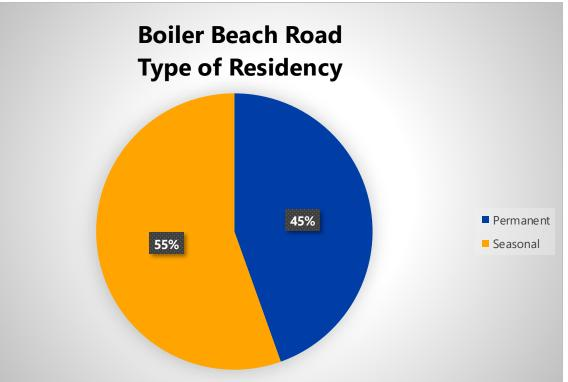
### **PROJECT GOALS**

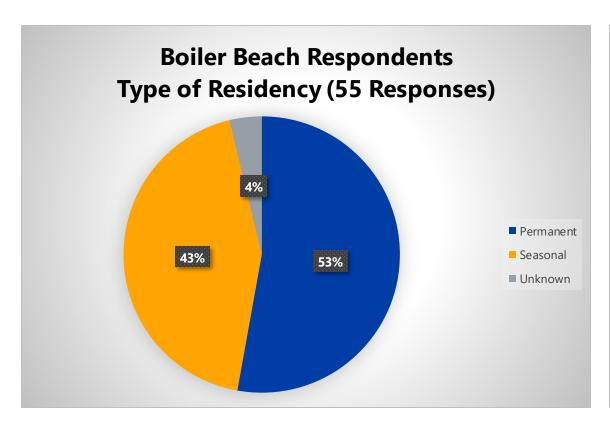


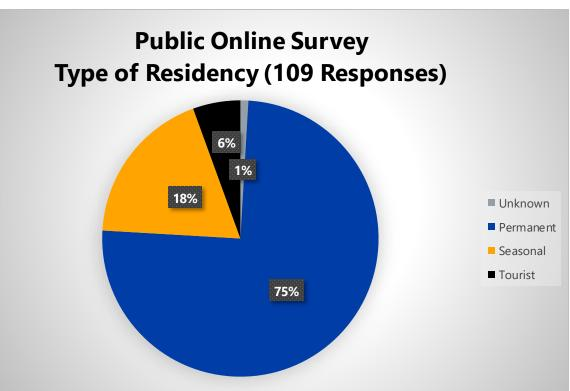
- Protect the natural environment
- Improve pedestrian safety
- Consider traffic speed
- Address storm drainage
- Identify potential intersection improvements
- Address area parking needs
- To coordinate any construction with the watermain replacement, north of Huronville Street

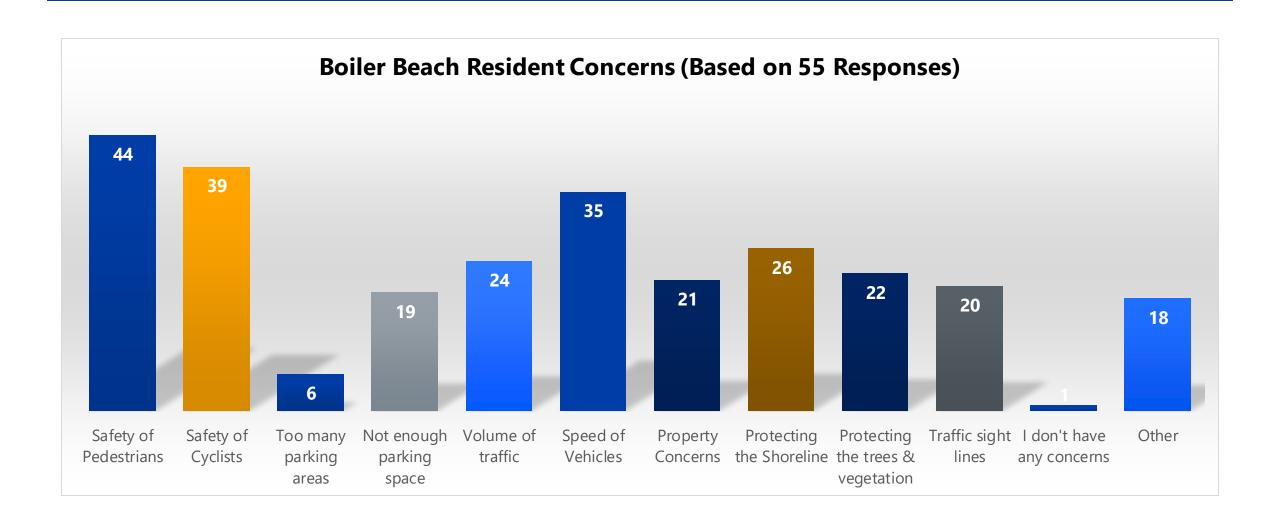


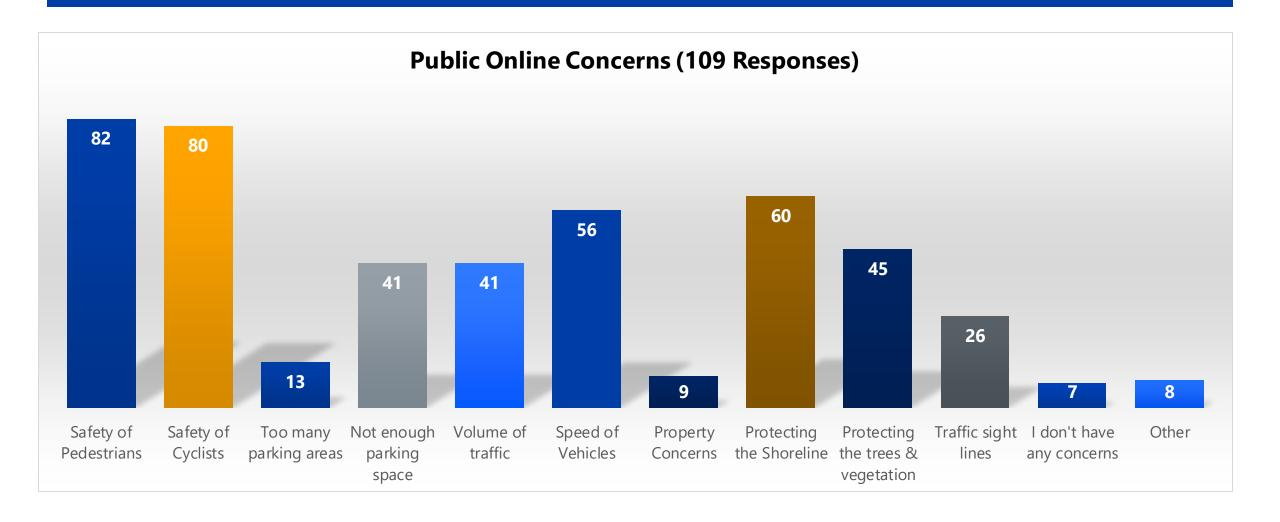


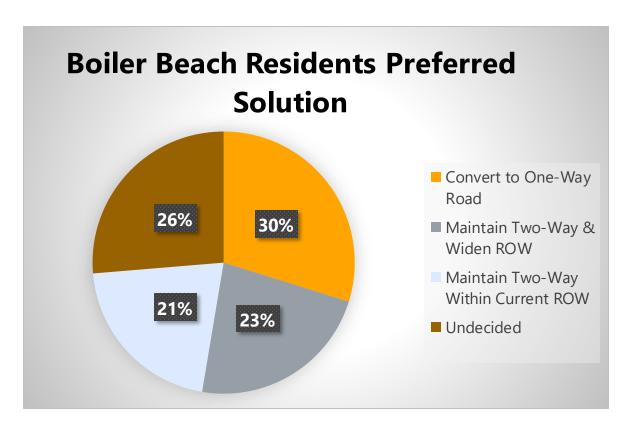


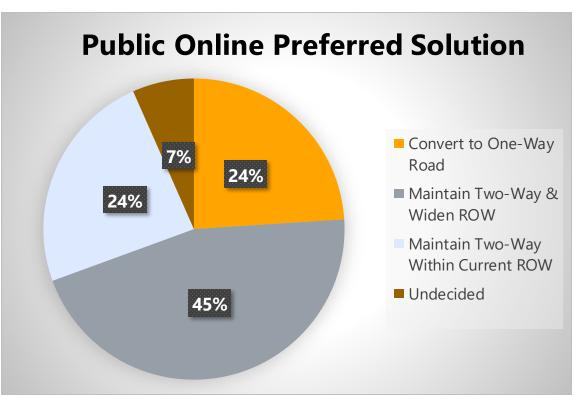














# Key Issues

### From the Comments Received to Date

# The 4 most common issues/concerns are:

- 1) Safety of Pedestrians
- 2) Safety of Cyclists
- 3) Protecting the Shoreline, and
- 4) Traffic Speeds



### Pedestrians

- With no sidewalk or pathway, pedestrians are required to walk on the road
- Provision of pedestrian crossings could also be considered at key locations
- Within Kincardine, a pathway / paved shoulder has been provided on the west side
- If a pathway is provided it should be extended to connect to Kincardine's existing pathway





# Cyclists

### Boiler Beach Road:

- Is designated as part of the Great Lakes
   Waterfront Trail
- Is a popular cycling route for families





# Protecting the Shoreline

- Remains an important goal of the Township
- Is vital to control erosion
- Limits the amount of the existing roadway right-ofway (ROW) that is available for improvements





# Protecting the Shoreline



The roadway is not centered in the ROW and the protected shoreline already occupies a variable portion of the existing 20 metre right-of-way

# Traffic Speeds

#### Speed Enforcement Evaluator

Location:

34 Boiler Beach Road

**Closest Cross Street:** 

**Huronville Street** 

**Analysis Dates:** 

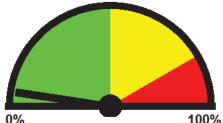
July 16, 2020 July 21, 2020

**Equipment Used:** 

Installed By: J.Y.

Requested By:

Total Percentage of Enforceable Violations



Posted Speed Limit: 40 KPH
Enforcement Tolerance: 10 KPH
Enforcement Limit: 51 KPH & Up

Percentage Above Limit: 4.8% Enforcement Rating: LOW

#### Speed Enforcement Evaluator

Location:

83 Boiler Beach Road

Closest Cross Street: Kennedy Road

Analysis Dates:

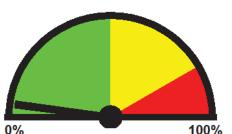
July 22, 2021 July 27, 2021

**Equipment Used:** 

Installed By: J,Y,

Requested By:

Total Percentage of Enforceable Violations



Posted Speed Limit: 40 KPH
Enforcement Tolerance: 10 KPH
Enforcement Limit: 51 KPH & Up

Percentage Above Limit: 4.3% Enforcement Rating: LOW

# Traffic Speed Surveys

#### Speed Enforcement Evaluator

Location:

18 Boiler Beach Rd

**Closest Cross Street:** 

Huronville St.

**Analysis Dates:** 

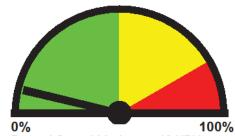
July 14, 2022 July 20, 2022

**Equipment Used:** 

Installed By: M.G.

Requested By:

Total Percentage of **Enforceable Violations** 



40 KPH Posted Speed Limit: Enforcement Tolerance: 10 KPH **Enforcement Limit:** 51 KPH & Up

Percentage Above Limit: 7.6% **Enforcement Rating:** LOW

#### Speed Enforcement Evaluator

Location: 56 Boiler Beach Rd

**Closest Cross Street:** 

Con. 12

**Analysis Dates:** 

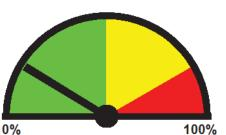
June 30, 2022 July 6, 2022

**Equipment Used:** 

Installed By: M.G.

Requested By:

Total Percentage of **Enforceable Violations** 

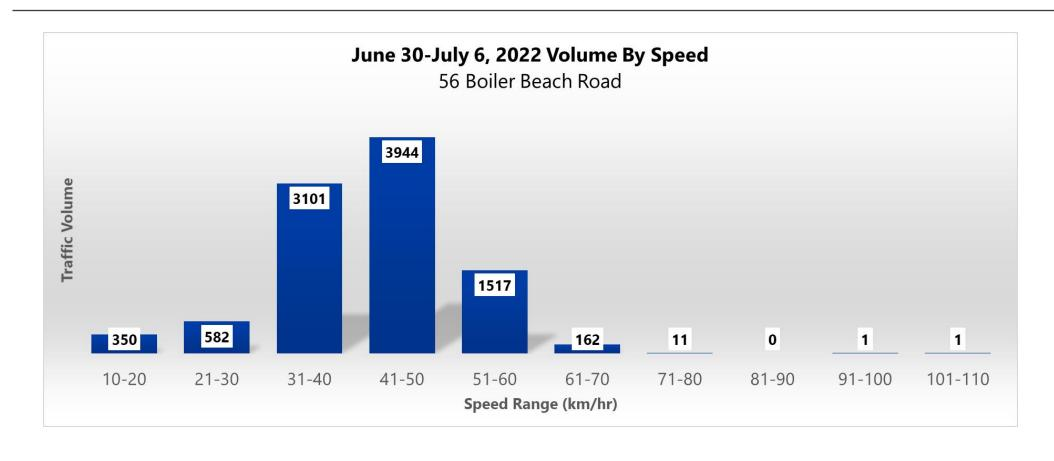


Posted Speed Limit: 40 KPH **Enforcement Tolerance: 10 KPH Enforcement Limit:** 51 KPH & Up

Percentage Above Limit: 17.5%

**Enforcement Rating:** 

# Speed Profile at 56 Boiler Beach Road



# Other Issues

# Parking

- Weekend on-street parking is typically concentrated in key locations along the corridor
- In some areas, parked vehicles can effectively reduce the roadway to a single lane





# Boiler Beach Road Parking



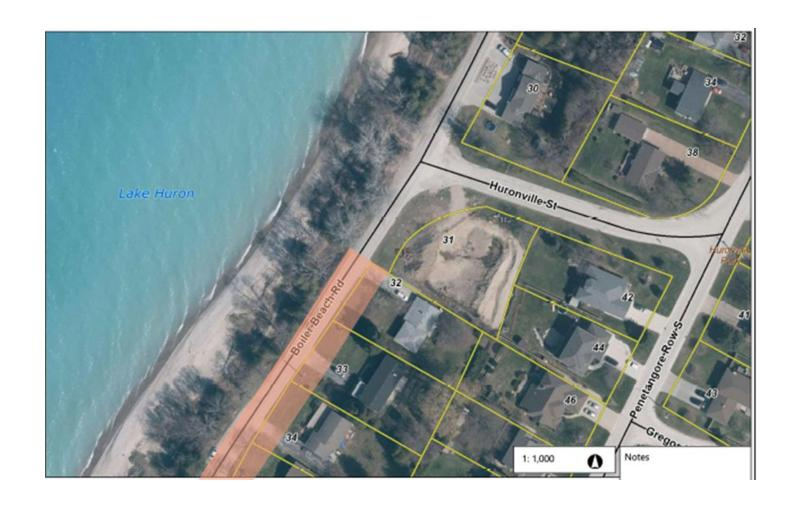
# Potential Alternatives

### These include:

- Maintaining two-way traffic
- One-way northbound traffic
- One-way southbound traffic

# Maintaining 2-way Traffic

A potential design alternative that would allow for a separate multi-use path while maintain 2-way traffic and parking would require additional property.



# Maintaining 2-way Traffic



### Potential Property Requirements

Property required to widen the roadway will also impact driveways, reducing the parking that residents currently have.

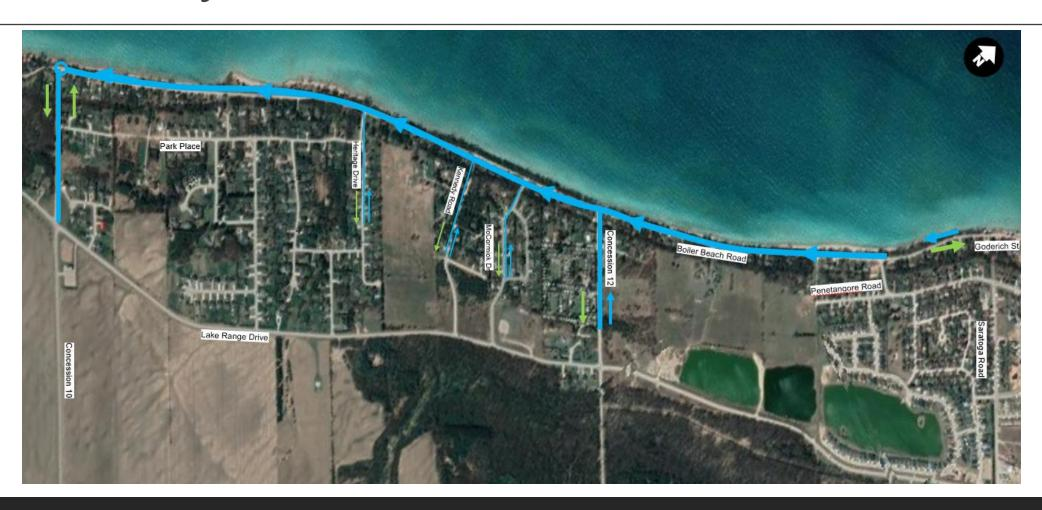
Impact on existing utilities would also need to be considered.



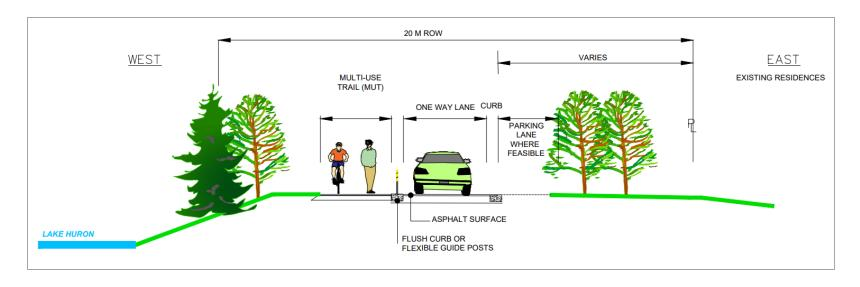
# One-way Northbound

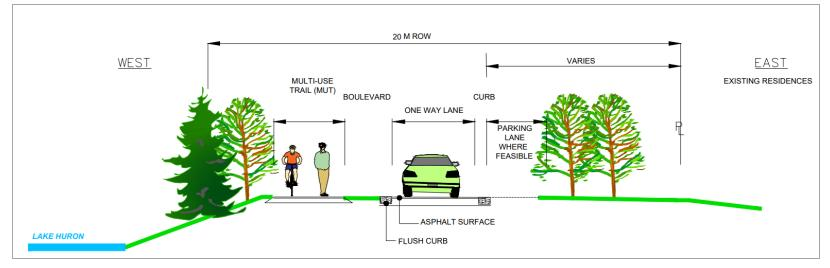


# One-way Southbound



### Sample Oneway Cross Sections





# One-way traffic:

- Reducing the roadway width will help control traffic speed (traffic calming)
- Would reduce traffic volumes along the corridor
- Limits property requirements while better accommodating pedestrians and cyclists
- Should result in a limited amount of out-of-way travel for resident's trips in the opposing direction (an average of up to approximately 2–3 minutes)

# Community Café

### Café Process

- •Participants will be divided into small groups to allow conversations and dialogue about different topics.
- •A recorder will make notes of the discussion of problems and potential solutions, and pose questions if needed to generate discussion.
- •At the conclusion of a discussion period, recorders will change tables, bringing new topics for discussion. Participants are free to sit out a session.

# Café Approach

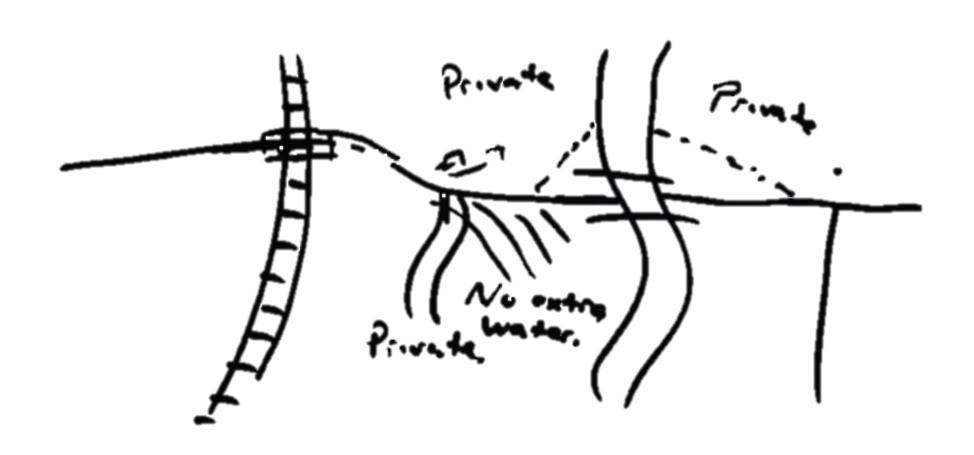
- Focus on dialogue between neighbours
- •We are here to listen to your values and priorities
- Informal discussion of topics
- Encouraged to doodle sketches
- Build consensus of perspectives
- Discussion will be recorded

# Small Group Discussions





# Sample Doodle



# Café Discussion Topics

- Concerns for Safety of Pedestrians and Cyclists
- Existing Traffic
- Consideration for One-way Traffic
- Parking and Other Concerns

# Next Steps

# Next Steps



Prepare Community Café Summary Report



Review of Alternative Planning Solutions



Evaluate Preliminary Alternatives



Present Report to Council for consideration as part of a potential future EA

# Next Steps

#### How can you remain involved in the Study?

- > Request that your name/e-mail be added to the mailing list
- > Contact the Township's representative or the consultant at any time:

#### Stephen Brook, P.Eng.

Project Manager, BT Engineering Inc. 509 Talbot Street London, Ontario N6A 2S5 Tel: 519-672-2222

Email: <u>Stephen.brook@bteng.ca</u>

#### **John Yungblut**

Director of Public Work Township of Huron-Kinloss 21 Queen Street P.O. Box 130 Ripley, Ontario N0G 2R0

Tel: 519-395-3735

Email: jyungblut@huronkinloss.com